# **Brimbank City Council Subdivision Review**

**Subdivision Review Report** 



# 1 Summary of recommendation

The Victorian Electoral Commission (VEC) is required under legislation for the electoral subdivision review to make a recommendation to the Minister for Local Government as to the location of the ward boundaries for the City of Brimbank (s.219L *Local Government Act 1989*). The VEC recommends that the boundaries of the following wards be changed:

- > Harvester; and
- Grasslands

The recommended location of the new ward boundaries can be seen in the map at the back of this Report. The black boundary lines represent the recommended ward boundaries.

# 2 Background

# 2.1 Legislative basis

Subdivision reviews are allowed for by the *Local Government Act 1989* (the Act). Their purpose is to consider the location of a municipality's ward boundaries to ensure the number of electors represented by each councillor is within 10% of the average number of electors represented by all councillors (compliance may be determined by reference to the number of electors at the time of the review or the projected number electors as at the entitlement date for the next general election).

Subdivision review provisions only apply to councils:

- ➤ that are not scheduled to conduct an electoral representation review before the next general election; and
- where, two years before the council is to hold a general election, the VEC considers that the boundaries for the wards of the Council are unlikely to meet the equality requirements of the legislation as at the time of their next general election.

(Based on projected enrolment estimates as at 31 October 2006, the VEC considered that City of Brimbank would have one ward (Harvester) that was unlikely to conform with the equality requirements of the legislation.)

A subdivision review is only required where the Minister for Local Government directs a Council to which the subdivision provisions apply to appoint an electoral commission to conduct a review.

The Brimbank City Council received notice in January 2007 pursuant to section 219K of the Act from the Minister for Local Government that the Council must appoint an electoral commission to conduct an independent subdivision review. The Brimbank City Council appointed the VEC to conduct the review.

#### 2.2 Scope of the review

Subdivision reviews can **only** look at the location of ward boundaries. They **cannot** look at the total number of councillors, the number of councillors in a ward, ward names, the external boundaries of a municipality, whether a municipality should be divided into two municipalities or amalgamated or any other such matters.

Electoral representation reviews (as opposed to subdivision reviews) consider a broader range of topics, including the number of councillors, whether or not there should be wards, how many councillors there should be in a ward and how many wards there should be (if any). The Brimbank City Council will undergo an electoral representation review considering these matters in 2011 or 2012.

### 2.3 The VEC's experience

The VEC has over ten years' experience in developing municipal ward boundaries, being contracted by councils to prepare options for their consideration and conducting independent electoral representation reviews of most of Victoria's municipalities. VEC staff have also worked for the Electoral Boundaries Commission during State redivisions. The VEC uses sophisticated mapping software, and has developed expertise in preparing electoral boundaries that both comply with legislative equality requirements and respect communities of interest.

#### 2.4 Electoral structure

The Brimbank City Council currently has eleven councillors elected from four wards (three wards with three councillors each and one ward with two councillors). The table below shows the number of current and projected electors in the existing wards as at 18 January 2008.

Ward	Councillors	Current Electors	Current Deviation	Projected Electors	Projected Deviation	Area (km²)
Grasslands	3	34,329	+3.05%	36,495	+6.65%	35.704
Harvester	3	29,819	-10.48%	30,359	-11.28%	30.034
Horseshoe Bend	2	22,998	+3.56%	23,072	+1.13%	25.094
Taylors Ward	3	35,001	+5.07%	35,554	+3.89%	32.521
Totals for all	11	122,147		125,480		123.353
Electorates						
Average per Councillor		11,104		11,407		11.21

Current Electors is derived from the number of legislative assembly electors enrolled on the State roll for the City of Brimbank and the number of electors from council records that have a council entitlement to be enrolled.

Projected Electors is based on the number of current electors plus the estimated increase or decrease in the number of electors in each ward up to 3 October 2008 (entitlement date for the 2008 Brimbank City Council elections). The VEC uses information from Department of Planning and Community Development and Council regarding housing developments, recent trends in enrolment, and population estimates from the Department of Sustainability and Environment to determine its projected estimates (refer Section 6.1 for more information on elector projections).

# 3 Subdivision review process

- 3.1 An up-to-date voters roll is prepared to determine the number of electors currently enrolled as at the time of the review and the projected number of electors likely to be enrolled at the time of the next general election.
- 3.2 Changes are modelled to the location of ward boundaries to achieve the equality requirements referred to in Section 2.1 using the number of electors projected to be electors on the entitlement date for the next general.
- 3.3 Where possible, a "minimal change" approach is used when moving the location of ward boundaries to ensure that changes affect as few electors as possible. (It should be noted that changes to the boundaries of wards that do not conform to the equal enrolment principles generally have a flow-on effect and changes may need to be made to the boundaries of other wards, even though they may currently conform to the equal enrolment principles.)
- 3.4 When modelling changes to ward boundaries, due consideration is given to the following factors:
  - relevant issues that were considered as part of the preceding representation review;
  - area and physical features of terrain;
  - > means of travel, traffic arteries, and communications and any special difficulties in connection therewith;
  - clear boundary delineators;
  - > community or diversity of interests; and
  - ➤ the likelihood of changes in the number of electors in the various localities before the next general election.
- 3.5 A map of the proposed boundaries is published in the newspapers used by Council circulating within the municipality informing the community of the changes and inviting written suggestions or objections about the proposed changes.
- 3.6 A report containing a detailed map of the proposed boundaries together with the rationale for the boundary changes and information about the process is made available for inspection at the offices of the VEC and Council. Alternatively, the report can be downloaded from the VEC's website or hard copies can be requested by contacting the VEC.
- 3.7 Written suggestions and objections are considered and if necessary, a public hearing is held where submitters who request to make an oral submission in support of their written submission can be heard.
- 3.8 The VEC will prepare a Report containing its final recommendation, which will be lodged with the Minister for Local Government not later than six months before the general election in respect of which the subdivision review is to be implemented. Copies of the Subdivision Review Report will be sent to Council and made available on the VEC website.

#### 4 Public Involvement

#### 4.1 Public Information

The VEC informed the community about the electoral subdivision review through:

- advertising in local newspapers;
- communicating with the City of Brimbank community through the use of media releases and the VEC website;
- > establishing a helpline for responding to questions from the community;
- releasing a Proposed Ward Boundaries Report on 3 March 2008 and making the report available at the Brimbank City Council offices, at the VEC office and on the VEC website;
- providing opportunity for people to make written submissions in response to the proposed boundaries; and
- providing the opportunity for people to speak in support of their submission at a public hearing.

# 4.2 Advertising

The VEC published a public notice of the review, detailing the process, advising that the Proposed Ward Boundaries Report had been released and indicating the proposed new ward boundaries. The notice appeared in the *Brimbank Leader*, the *Sunshine Advocate* and the *Keilor/Sunshine/St Albans Star* on 4 March 2008. See Appendix 7.1

#### 4.3 Media Releases

A media release designed to supplement the paid advertising was distributed to the *Brimbank Leader*, the *Sunshine Advocate* and the *Keilor/Sunshine/St Albans Star*. See Appendix 7.2

#### 4.4 VEC website

The VEC used its website to deliver information and to provide transparency in the review process. The VEC's website can be viewed at www.vec.vic.gov.au.

## 4.5 Helpline

The VEC established a helpline to assist with public enquiries concerning the electoral subdivision review process.

# 5 Proposed Ward Boundaries Report

The VEC's Proposed Ward Boundaries Report provided details of the VEC's proposed new boundaries and invited public comment on them. In developing the proposed boundary model, the VEC aimed to achieve the best possible balance between the criteria outlined under 3.2 to 3.4 above. Above all, it is essential that the number of electors represented by each councillor is within 10% (plus or minus) of the average number of electors represented by all councillors at the time of the next election.

#### 5.1 Submissions

The VEC did not receive any submissions by the closing time (Tuesday 25 March 2008 – 5:00 pm)

## 5.2 Public hearing

As there were no submissions, there were no requests to be heard in person, so the planned public hearing was not held.

# 6 Findings and recommendation

### 6.1 The VEC's proposed ward boundaries

In the Proposed Ward Boundaries Report the VEC noted that for the wards to conform to the equality requirements of the legislation at the next election it was necessary to alter the boundaries so there were more electors in the Harvester Ward.

The table of elector statistics under Section 2.4 shows that Harvester Ward is currently outside the 10% deviation allowed by legislation. It is expected that the deviation for this ward will further decline as development occurs in other parts of the municipality in the period leading up to the elections in November of this year.

The VEC is using the number of electors projected to be electors as at the time of the next general election as compliance to the equality provisions of the legislation referred to in Section 2.1. The projected elector estimates are subject to variation as they are dependant upon many factors, some of which may or may not occur. The projected elector estimates are at the high end of the projection scale and the VEC is confident that the number of electors in each of the proposed wards at the time of the next election will be no more than that projected.

To achieve the increase in the number of electors in the Harvester Ward, the VEC suggested that the most preferable change was to move the boundary between Harvester and Grasslands wards to include the locality of Derrimut in Harvester Ward.

The VEC recognises that from a community of interest perspective this is not ideal, but as noted in the Proposed Ward Boundaries Report, there were no ideal areas from a community of interest perspective to include in the Harvester Ward from either Grasslands Ward and Horseshoe Bend Ward (the two wards that adjoin Harvester Ward). Moving electors from the Grasslands Ward avoided any flow-on effect to other wards and minimised the number of electors affected by this review.

#### 6.2 The proposed boundaries are tested

By releasing proposed boundaries the Brimbank City Council community had the opportunity to comment on the proposed changes before the VEC makes a recommendation to the Minister for Local Government.

As there were no submissions in response to the proposed boundaries, the VEC sees no reason to change its initial proposal.

#### 6.3 Recommendation

Having taken into account all relevant factors, the VEC recommends that the ward boundaries as proposed in the Proposed Ward Boundaries Report and detailed in the map at the end of this Report be adopted for the City of Brimbank.

Steve Tully Electoral Commissioner

# Appendices

#### 7.1 Public notice of the subdivision review

# **Electoral Subdivision Review** Brimbank City Council

#### Minor Adjustment to Ward Boundaries

To prepare for the November council elections, a subdivision review will be conducted. The number of voters represented by each councillor should be similar; a sudivision review will ensure this balance. The review only deals with the ward boundaries, and will not change the number of councillors, the number of councillors per ward, the voting method or the ward names.

The Victorian Electoral Commission (VEC) has been appointed by the Brimbank City Council to conduct the review. The VEC has released a Proposed Ward Boundaries Report. The proposed boundary changes, which realign elector numbers within acceptable tolerances, can be seen in the map on the right.

#### How can I get involved?

The VEC is asking for public feedback on the proposed ward boundaries. All interested individuals and groups are asked to provide written submissions by 5.00 pm, 25 March 2008. The Proposed Ward Boundaries Report contains information on how to make a submission and is available from the VEC at www.vec.vic.gov.au or on 13 18 32. Copies are also available for viewing at the Council Chambers, Municipal Offices, Alexandra Avenue, Sunshine.

Submitters who ask to speak in support of their submission can do so at a public hearing on 31 March 2008 starting at 6.30 pm. This hearing will be at the Council Chambers, Municipal  $\,$ Offices, Alexandra Avenue, Sunshine.

Submissions can be sent to the VEC at:

- Level 8, 505 Little Collins Street, Melbourne, Vic. 3000;
- · brimbank.review@vec.vic.gov.au; or
- faxed to (03) 9629 9330.

#### What does the VEC consider?

When recommending ward boundaries, the VEC's considerations will include:

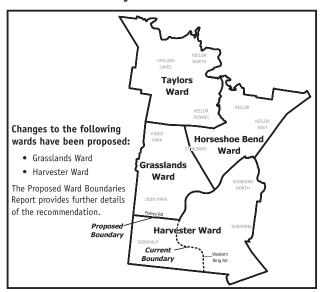
- · communities of interest;
- clear, identifiable boundaries; and
- · geographic features that link or divide communities.

Above all, it is essential that the voter numbers represented by each councillor are within 10% of the average for the municipality at the next elections.

#### Final recommendation

On 21 April 2008, a Final Report will be sent to the Minister for Local Government and made available to the public. If accepted, the changes will come into effect for the Brimbank City Council elections in November 2008.

#### **Preliminary Recommendation**



For enquiries in languages other than English call our interpreting service:

- በአጣርኛ 9209 0190 Amharic عربي 9209 0100 Arabic **Bosanski** 9209 0191 Bosnian
- ・Hrvatski 9209 0102 Croatian・粵語 9209 0101 Chinese (Cantonese) ใช 9209 0192 Cambodian ・ ودون 9209 0193 Dari Еλληνικά 9209 0103 Greek 한국어 9209 0194 Korean Македонски 9209 0105 Macedonian
- ・國語 9209 0106 Chinese (Mandarin) С рпски 9209 0107 Serbian Soomalii 9209 0108 Somali Español 9209 0109 Spanish Việt-ngữ 9209 0111 Vietnamese Türkçe 9209 0110 Turkish
- Italiano 9209 0104 Italian فارسى 9209 0195 Persian Русский 9209 0196 Russian · All other non-English languages 9209 0112

Subdivision review publications are available in large print upon request.

For further information visit www.vec.vic.gov.au or call 13 18 32

Victorian Electoral Commission VEC



# Media Release Victorian Electoral Commission VEC



For release from Monday, 3 March 2008

# PUBLIC INPUT SOUGHT ON NEW WARD BOUNDARIES FOR THE CITY OF BRIMBANK

In preparation for the November 2008 local council elections, the ward boundaries in the City of Brimbank need to be altered so that each person's vote has the same value. The Victorian Electoral Commission has been appointed by the Brimbank City Council to conduct an electoral subdivision review to recommend new ward boundaries.

The VEC proposes to alter the boundary between Grassland Ward and Harvester Ward. The VEC is now seeking feedback on the proposed new ward boundary.

Submissions must be received at the VEC by 5.00 pm on 25 March 2008. A public hearing for people to speak in support of their submissions, if they have requested to do so, will take place at the Council Chambers, Municipal Offices, Alexandra Ave, Sunshine on 31 March 2008 at 6.30 pm.

The Preliminary Ward Boundaries Report, which contains details of the recommendation and information on how to make a submission, is available from the VEC or can be downloaded from www.vec.vic.gov.au Copies are also available for viewing at the Municipal Offices, Alexandra Ave, Sunshine.

"During a subdivision review, ward boundaries are re-drawn so that the 'one vote, one value' principle can apply at the next election," said Mr Steve Tully, Victorian Electoral Commissioner.

On 21 April 2008, the VEC will make a final recommendation which will be sent to the Minister for Local Government and made available to the public. If accepted, the new ward boundaries will come into effect for the local council elections in November 2008.

A subdivision review can only make recommendations to change ward boundaries. The number of councillors in the municipality, number of councillors in each ward, voting method and ward names cannot be altered.

- ENDS -

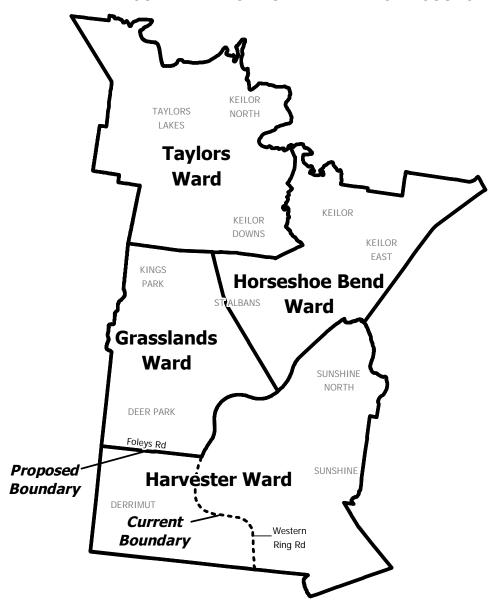
Media releases are available from the VEC website http://www.vec.vic.gov.au/rrreleases.html

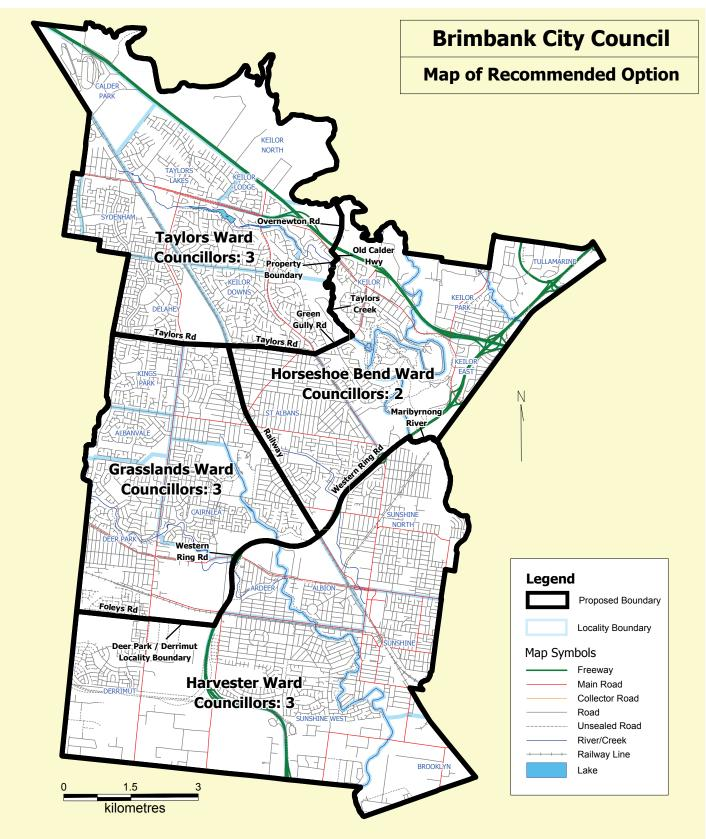
For further media information:

Chris Gribbin Victorian Electoral Commission Tel: 9299 0737

# **Media Fact Sheet**

## MAP OF PRELIMINARY RECOMMENDATION FOR BRIMBANK CITY COUNCIL





#### **Ward Statistics**

walu Staustics							
Ward	Councillors	Voters at 18 Jan 08	Deviation	Est. Voters at 3 Oct 08	Deviation	Area (sq km)	
Grasslands	3	32,678	-1.90%	34,096	-0.37%	22.945	
Harvester	3	31,470	-5.53%	32,758	-4.28%	42.775	
Horseshoe Bend	2	22,998	+3.56%	23,072	+1.13%	25.09	
Taylors	3	35,001	+5.07%	35,554	+3.89%	32.529	
Totals for all Electorates	11	122,147	-5.53% to +5.07%	125,480	-4.28% to +3.89%	123.34	
Average per Councillor		11,104		11,407		11.21	



